#### Scoville Park Master Plan Update



Presentation March 21st, 2018





## Tonight

- Brief Review of Park District's Planning Process
- Cost of Renovations and Repairs from 2013
- Brief Review of Master Plan 2010
- A Comparison : The Park before and after Renovations
- Some Suggestions for new Elements
- Your opinions and Ideas





"Make the park more open and inviting" Major Concern of Community Members 2010

"What is Oak Park's most lovely park? I'd say Scoville Park". Dan Haley, Wednesday Journal, 2018

"and newly crafted, spacious entries at Lake and Oak Park and Oak Park and Ontario, this park is open and accessible". Dan Haley, Wednesday Journal, 2018





#### **Construction Costs**

• Essential Peace Memorial Restoration 2010 : \$320,000



"There is the World War 1 monument Peace Triumphant, at the summit of the crest. As profound and meaningful, as handsome and well cared for as any war remembrance a small town can boast" Dan Haley, Wednesday Journal, 03.14.2018



And now it has an Appropriate Setting



• Park Renovation completed 2013 : Centennial of Jensen's Design

Renovation of Park : Construction Cost \$2.2 M

Grant Awarded to PDOP \$1.6 million

Please Note: Improvements were to be carried out in 4 Phases over many years

However the PDOP won IDNR PARC grant of \$1.6 million As a result the work was completed in a single phase





Illinois Department of Natural Resources PARC grant \$1.6 million

#### PDOP

Made Application. Made presentations & gathered support from local Historical Groups & Village Historic Preservation Commission.

Altamanu Researched Jensen's Original Designs Showed How the Park Changed over Time Showed How the New Plan Restored some of Jensen's Path System and How the New Plan Interpreted Jensen's Design Prepared Presentations to IDNR





# The Scoville Park Site Master Plan – Process in 2010

Friday, March 5

March 3rd and 4th

Wednesday, March 24th Thursday March 25th

Wednesday, April 21st Thursday, April 22nd

Monday, April 26th

Tuesday, May 11th

Tuesday, May 25th

Thursday, June 3rd

Thursday, June 17th

Greening Advisory Committee Walk Through

Focus Group Meetings at Library

Community Meeting #1 at Library 1<sup>st</sup> Questionnaire posted

Community Mtg #2 at Library 2<sup>nd</sup> Questionnaire posted

C.O.W. Field Center

Community Mtg #3

Community Mtg #4

C.O.W. at the Conservatory

Park Board Mtg. at Administrative Center



Additional meetings held about Tennis Courts & potential locations for the fountain



#### Scoville Park was a Close Call: 1910 Hotel Proposed on Site



Scoville was "Sacred Ground dedicated to the future glory of the community"

stand on leased ground. But it is a harbinger and a warning of what we may expect to befall this beautiful site if the people of Oak Park do not wake up and take this ground over for public uses. We have been asleep long enough on the playground and park question. If we continue to drowse along we shall deserve to lose this and every other opportunity for the acquisition of public grounds.

#### Submitted by Nancy Holmes

#### From 2010 Master Plan Process : Site History

Scoville Origin Point of Oak Park 2010 Site Master Plan 2009 Restoration of WW1 Memorial 2003 New Library opens & Grove becomes a public plaza 2002 listed on National Register of Historic Places 1980's path changes, plaza rebuilt, playground moved/rebuilt, hardscape at Plague, and planting beds at memorial 1960's paths changed, Wright-Boch fountain relocated and restored, plaza constructed 1947 SE corner opened up and fence removed 1936 Comfort Station by R. Hotchkiss constructed 1927 Kettlestrings Plaque installed 1925 WW1 Memorial "Peace Triumphant " dedicated 1913: House is demolished and Jens Jensen begins design for a park Jens Jensen forms "Friends of our Native Landscape" 1912: Park District Established, buys Scoville home 1908 Jensen helps found The Prairie Club 1888. Library is built 1871 James Scoville buys and subdivides land 1857: James Scoville buys land including the site 1833. Joseph Kettlestrings buys land

Oak Savanna along edge of The Oak Pai

#### 1912 Park District Established Buys Scoville Home

### Detailed Site Examination : Especially the Jensen Plan

Overlay of Jensen Plan of 1913 over park 2010. Jensen's Paths in Orange



- Need Path along Ontario
- Fence to protect Playground but with another northern entrance
- Tot lot to be updated and remain 2-5 age group
- Improve tennis courts and lights (but how many was in question)
- Direct Access and Plaza around the Peace Memorial
- Expand meadow but keep it passive
- Path along southern edge of the meadow (Lake Street)
- Stage integrated into park
- Open up entry at Oak Park & Lake

### <u>Make park more 'open and inviting'</u> <u>but discourage hanging out in problem areas.</u>





## Concerns after 4<sup>th</sup> Community Meeting





"Citizens at the meetings disagreed on whether to remove one of the park's lit tennis courts to expand the park's playground, as well as the eventual location of the Frank Lloyd Wright-designed fountain.....

Wednesday Journal 5/26/2010





#### As a result

PDOP requested Altamanu to carry out a study numbering all tennis courts in Oak Park and determining distance from each other and how many were needed compared to national standards.

- Another community meeting was held that was heavily attended by supporters of the tennis courts. The 3 courts were restored.
- After multiple Board of the PDOP meetings the Fountain Remained at Current Location

But Most were Very Pleased with both the Process and Design 5/26/2010

"I think what you achieved here is a synthesis between man and nature," said *Redd Griffin*, board member of the Ernest Hemingway Foundation of Oak Park.





#### SE Park Entry on Oak Park Avenue 2010



### Find the Entry!!





## SE Park Entry on Oak Park Avenue 2010



### **Comments From Community Meeting in 2010**

"<u>Not very welcoming</u> - Entryway almost hidden – Open up plaza to welcome residents, Provide lots of seating that can be seen from Oak Park Avenue – Needs a Floral Display"







## Design Concept "Welcome with Open Arms"



#### SE Park Entry on Oak Park Avenue After Renovation













#### **Opens to Park**




## Entry welcomes visitors and has become a Place





#### How it is Used










### Enhanced Aerial Showing Desire Line Oak Park to Library 2010




PARK DISTRICT of OAK PARK

Scoville Park Master Plan Update - Park District of Oak Park



landscape architecture + urban design + planning

### Why? Because of Mound and Wall in Front of Library



PARK DISTRICT of OAK PARK

Scoville Park Master Plan Update - Park District of Oak Park



landscape architecture + urban design + planning

## Other Issues : The Temporary Stage 2010



Issues: Liability due to temporary design and during erection/dismantling Cost of labor, Storage and Stage was to be Replaced due to Age





## Stage became part of Path System and Design Aesthetic



#### Power for Stage Added. New Path Completes a <u>Peripheral Circuit</u> around Park. It also provides a <u>Pleasant Path to Library</u>





## Stage became part of Path System and Design Aesthetic



" and a sage area near Lake Street that is both a focal point when the bands are playing and invisible otherwise".

Dan Haley, Wednesday Journal, 03.14.2018





### Meadow was also Enlarged



#### Added much needed space and Path for Day in the Village





#### **Stage After Renovation**







"One area that nearly everyone involved sought to change is the alcove on the park's southwest corner. The area that has been a hotspot for drug users for years and is difficult for police and other officials to see into, according to police and Park District officials". Wednesday Journal 5/26/2010





#### South West Entry 2010 : Restricted Views



#### Mounds and Trees Obscure Corner





# South West Entry 2010 : Small Entry



## South West Entry 2010 : Wall Blocked Views and Entry



#### "How do you get into this Park? Not Very Welcoming"





### View from Other Side : Reading Area 2010



#### Unpleasant concrete seating and retaining walls.
















#### South West Entry 2010







# Proposed South East Entry 2010



" Its all about the Memorial, Open Park and Provide Views to Memorial"





# **Design Comparison**





# After Renovation Opens Up to Park and View of Memorial







# Entry After Renovation Opens Up to Park and to Library



# Park separated from Library by Walls, Mounds and Planting







# Park separated from Library by Walls, Mounds and Planting



#### Desire Line From Oak Park Ave to Library 2010






People wore a path through the planting to Library





# Library Plaza : View where there used to be a Wall







# Library Winter 2017



# Library Winter 2017

"How about that library, shining down on Scoville Park, its glass and copper façade, always a stunner" Dan Haley Wednesday Journal 03.14.18

裔

# Library Winter 2017

"How about that library, shining down on Scoville Park, its glass and copper façade, always a stunner" Dan Haley Wednesday Journal 03.14.18

# North West Side : Playground in 2010







# Playground in 2010 : No Fence & Surface Deterioration










# Desire Lines, Erosion and Mud, No Protection From Street









# New North Entry, Playground & Restrooms After Renovation



"rest stations... that work and are unlocked for the first time in decades" Dan Haley, Wednesday Journal, 03.14.2018





# Playground is more then 3 times the size of the Old One







#### There Were Issues with the Poured - In - Place Surface







### Need for a Path Along Ontario in 2010








## 2010 and After Renovation







#### North East Corner in 2010







## North East Corner After Renovation







#### Added Bump Out to Reduce Crossing Distance



PARK DISTRICT of OAK PARK



The World War I Memorial

Designed by Oak Park sculptor Gilbert P. Riswold in 1921

Fabricated by American Art Bronze Foundry in Chicago

Dedicated on November 11, 1925





#### **Restoration of the Memorial**









## **Restoration of the Memorial**




#### Conservation by Sculpture & Objects Studio, Forest Park, IL





# Comparison : Restored Monument Unveiled Nov. 7, 2010









## Approach to the Monument Before Renovation




No Direct Link Between Meadow & Memorial. R R Ties acted as Barriers





### **R** R Ties were falling Apart







# New Plaza Design Interpreted Jensen's Original Design

Jensen had a proto-council ring at Scoville, it became one of his signature design elements



"We can interpret this element and design an urban plaza for today" Community Meeting 2010

#### Laid Out Various Potential Spaces On Site







# Before Renovation of Memorial & Peace Plaza







#### **After Renovation**








#### How It Is Used







#### How It is Used







## Flower Beds were Popular in 2010





Scoville Park Master Plan Update - Park District of Oak Park



ruscope architecture + urban design + planni

# Some Residents Think There Should Be More Flowers





Scoville Park Master Plan Update - Park District of Oak Park



nascape architecture + urban design + plarini

### **Construction of Peace Plaza**




Major Trees Protected by Root Pruning & Root Aeration Matting









Scoville Park Fountain or the Horse Show Fountain Wright in collaboration & sculptor Richard Bock Originally installed on Lake Street in 1903 Close to the center line of the park Deteriorated over time and demolished Replica installed 1969 Commemorating Wright's 100<sup>th</sup> birthday





## Fountain 1903



Note: Houses on Lake Street





## Fountain 1909 on Lake Street



## Note: Scoville House on Hill, Fence Around the Park and Older Lower Elevation of Lake Street





## Fountain 1940




Note: Scoville House Gone, Elevation of Lake Street & Metal Bands Holding the Fountain Together





## **Current Condition**







# Wright Design?





of OAK PARK



## **Potential Additions to Park**







# Potential Additions to Park : Consider a Park within a Park







# **Potential Additions to Park**

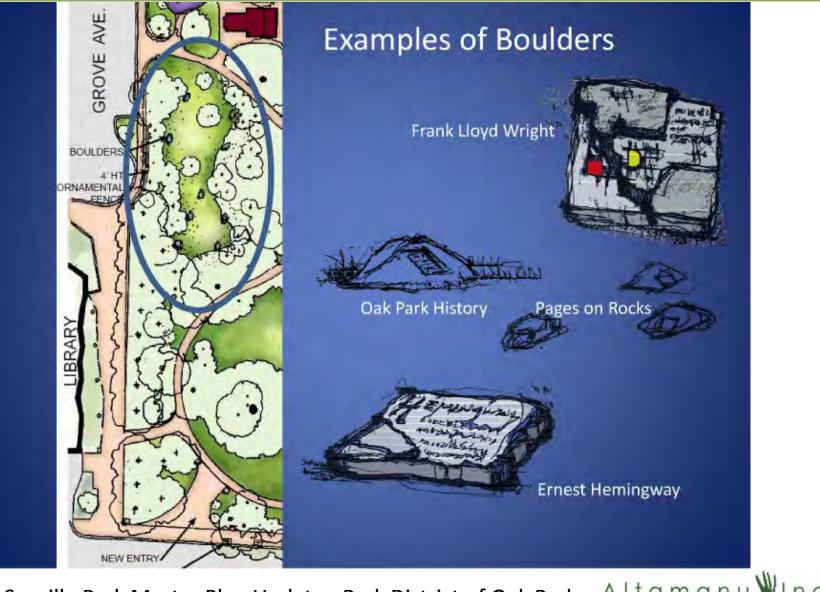








# **Potential Additions to Park**







# **Design Comparison Before and After Improvements**







## **Your Comments**





